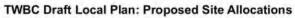
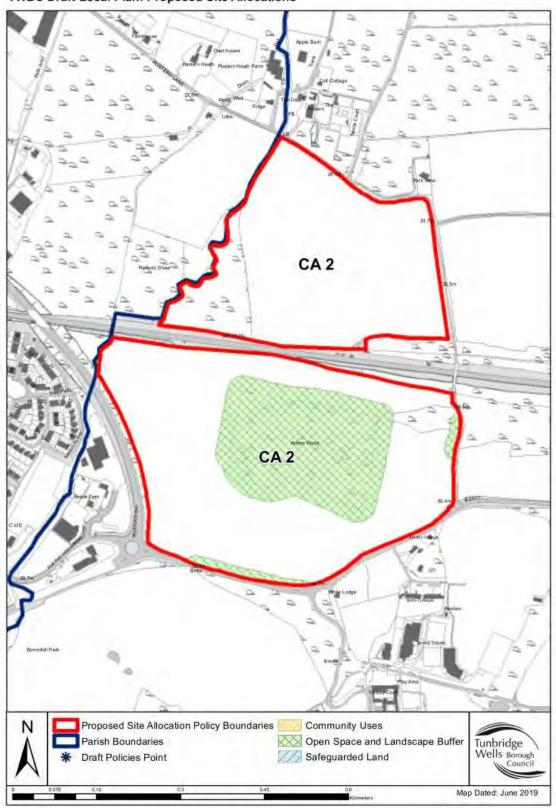
### Appendix 1: Maps showing sites of cross boundary significance in Draft TW LP (Sept 2019)

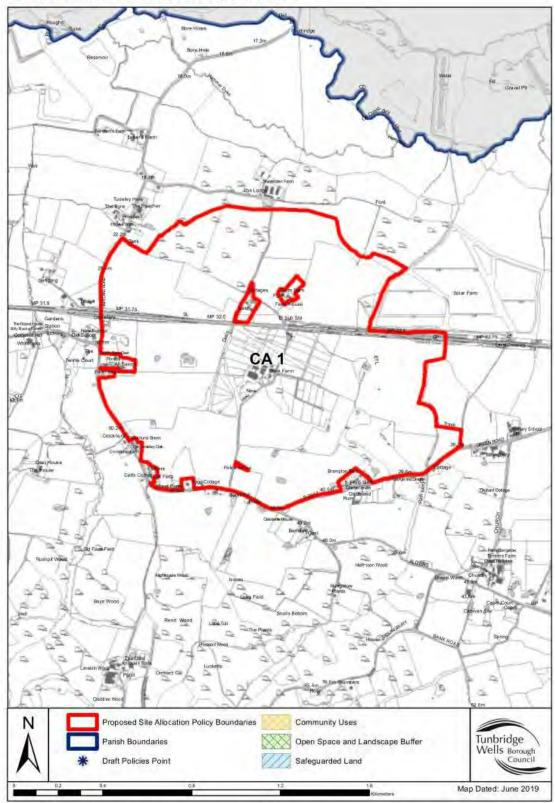
### 1. Site of proposed new secondary school at Capel (Policy AL/CA2)





## 2. Site of proposed new settlement at Tudeley (Policies STR/CA1 and AL/CA1)

#### TWBC Draft Local Plan: Proposed Site Allocations

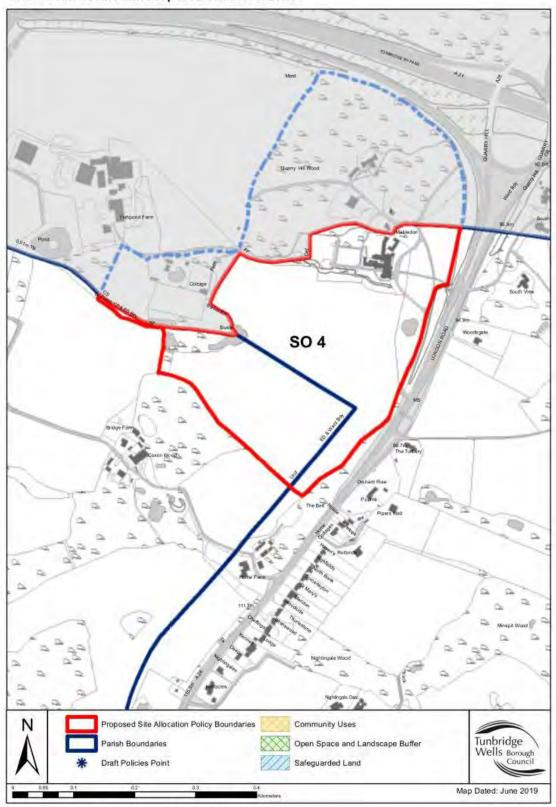


#### 3. Site Allocations at Paddock Wood (Policies STR/PW1 and AL/PW1)

TWBC Draft Local Plan: Proposed Site Allocations PW,1 Paddock Wood PW 1\_1 PW190 PW-1-8 PW 1\_10 Proposed Site Allocation Policy Boundaries Community Uses Tunbridge Wells Borough Council Parish Boundaries Open Space and Landscape Buffer Draft Policies Point Safeguarded Land Map Dated: June 2019

## 4. Mabledon House (Policy AL/SO4)

TWBC Draft Local Plan: Proposed Site Allocations



## 5. Site at Mabledon and Nightingale (Policy AL/SO3)

TWBC Draft Local Plan: Proposed Site Allocations Proposed Site Allocation Policy Boundaries Community Uses Tunbridge Wells Borough Council Open Space and Landscape Buffer Parish Boundaries Draft Policies Point Safeguarded Land Map Dated: June 2019

# 6. Proposed Employment Land at Longfield Road, Tunbridge Wells (Policy AL/RTW12)

**RTW 12** Proposed Site Allocation Policy Boundaries Community Uses Tunbridge Wells Borough Council Parish Boundaries Open Space and Landscape Buffer Draft Policies Point Safeguarded Land Map Dated: June 2019

TWBC Draft Local Plan: Proposed Site Allocations